

ATTENDANCE ZONING

REQUEST FOR APPROVAL

SCHOOL BOARD MEETING

June 8, 2021

ATTENDANCE ZONING GOALS

- •Create Attendance Zone for High School III
- •Relieve Overcrowding
- •Plan with additional growth in mind
- •Adjust the Attendance Zone of the Nocatee DRI (West End at Town
- Center and River Landing)
- •Obtain community input
- •Ensure quality education for our children

SCHOOL BOARD MEETING





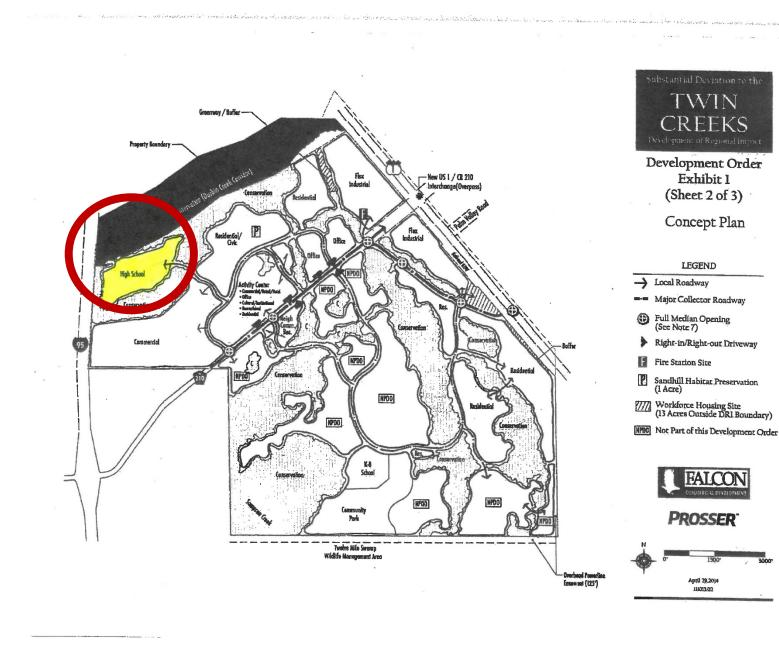
HIGH SCHOOL III 2022-2023

SCHOOL BOARD MEETING

June 8, 2021

HIGH SCHOOL III LOCATION:

TWIN CREEKS



PLAN D

ATTENDANCE ZONING: HIGH SCHOOL III



High School III's Proposed Plan includes

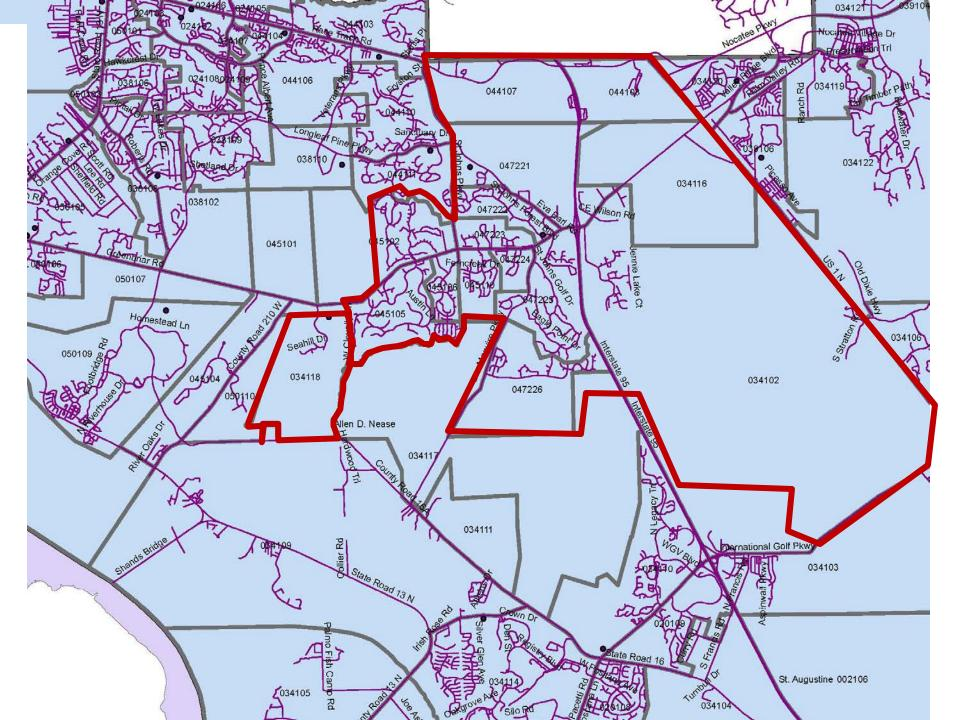
- Areas currently zoned to Bartram Trail HS that are also zoned to Liberty Pines Academy (Geocodes 047221, 047222, 047223, 047224, 047225 & 047226)
- Stonehurst Plantation (Geocode 045110)
- Johns Creek (Geocode 045106)
- Cimarrone (Geocode 045102)
- South Hampton (Geocode 045105)
- Shearwater (Geocode 034118)
- Areas currently zoned to Nease HS that are located on
 - CR 210 between I-95 and US 1 including Twin Creeks DRI & Sandy Creek (Geocodes 034105 & 034116)
 - RaceTrack Road (Geocodes 044107 & 044108)





PROPOSED ATTENDANCE ZONE CHANGE:

HIGH School III Plan D



HIGH SCHOOL III ATTENDANCE ZONE

Proposed Zone Current Students (9-12): Attending Zoned School: Proposed Zone Current Students (7-9): Proposed Zone Current Students (7-10):

Proposed Zone w/ 1 yr growth (Opening Yr): Proposed Zone w/ 2 yrs growth (2023-2024): Proposed Zone w/ 3 yrs growth (2024-2025): 1591 students
1388 students (87%)
1244 students
1686 students

1344 students (8%)1921 students (8%)2075 students (8%)

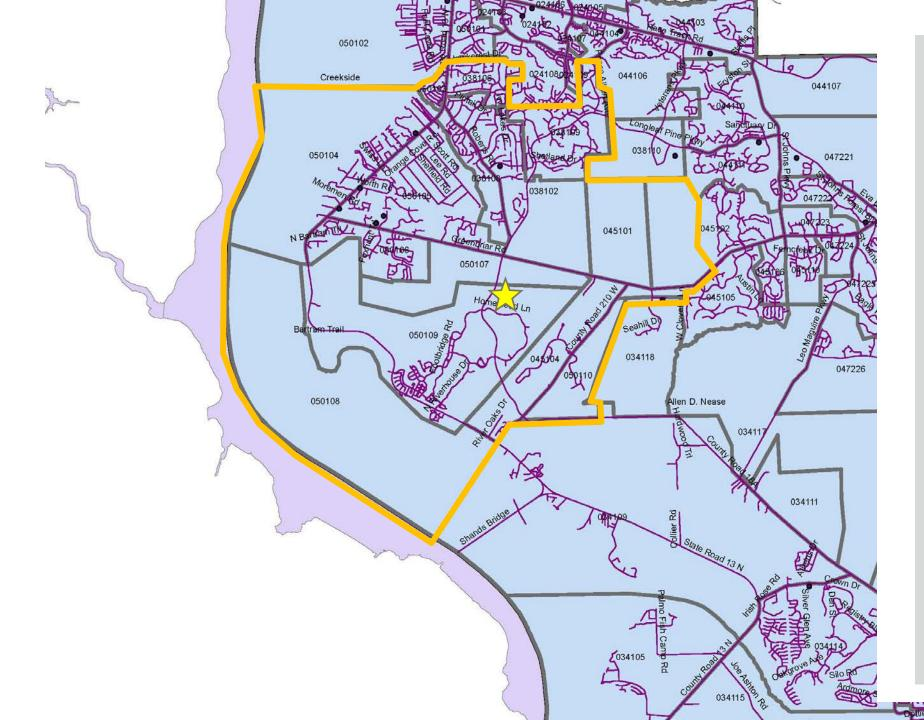


Bartram Trail High School proposed zone includes

Areas currently zoned to Bartram Trail HS with the **exception of**:

- Areas currently zoned to Bartram Trail HS that are also zoned to Liberty Pines Academy (Geocodes 047221, 047222, 047223, 047224, 047225 & 047226)
- Stonehurst Plantation (Geocode 045110)
- Johns Creek (Geocode 045106)
- Cimarrone (Geocode 045102)
- South Hampton (Geocode 045105)
- Shearwater (Geocode 034118)





PROPOSED ATTENDANCE ZONE CHANGE:

03412

BARTRAM TRAIL HIGH School Plan D

BARTRAM TRAIL HIGH SCHOOL ATTENDANCE ZONE

Proposed Zone Current Students (9-12): Attending Zoned School: Proposed Zone Current Students (7-9): Proposed Zone Current Students (7-10):

Proposed Zone w/ 1 yr growth (Opening Yr): Proposed Zone w/ 2 yrs growth (2023-2024): Proposed Zone w/ 3 yrs growth (2024-2025): 2095 students 1831 students (87%) 1588 students 2078 students

2580 students (8%) 2316 students (8%) 2502 students (8%)

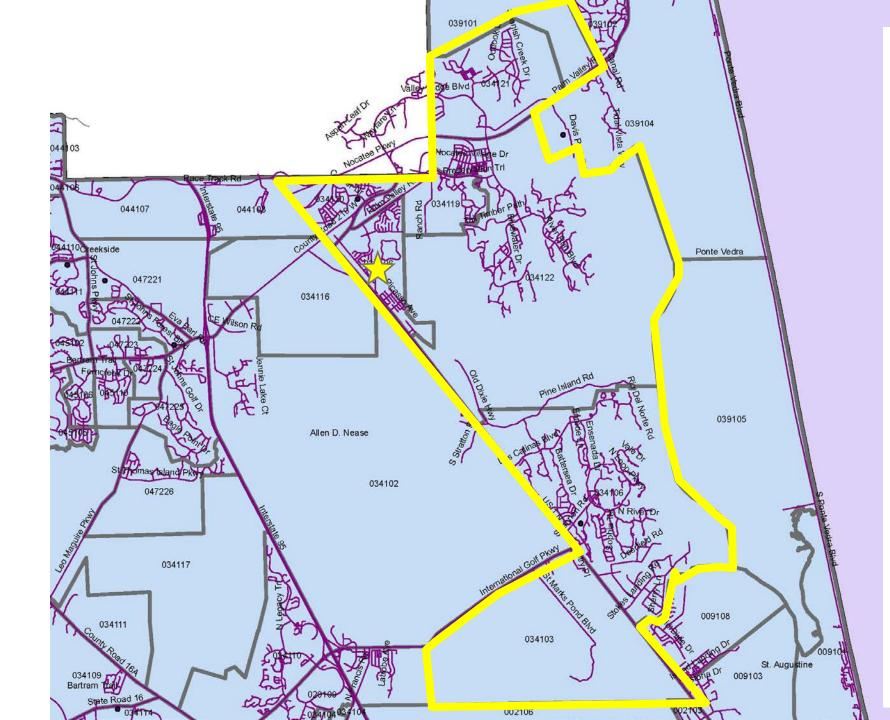


Allen D. Nease High School proposed zone includes

Areas currently zoned to Nease HS with the **exception of**:

- CR 210 between I-95 and US 1 including Twin Creeks DRI & Sandy Creek (Geocodes 034105 & 034116)
- RaceTrack Road (Geocodes 044107 & 044108)





PROPOSED ATTENDANCE ZONE CHANGE:

ALLEN D. NEASE HIGH School Plan D

NEASE HIGH SCHOOL ATTENDANCE ZONE

Proposed Zone Current Students (9-12): Attending Zoned School: Proposed Zone Current Students (7-9): Current 10th Graders (Seniors in 21-22)

Proposed Zone Opening TCHS Proposed Zone w/ 1 yrs growth (Opening HS III) Proposed Zone w/ 2 yrs growth Proposed Zone w/ 3 yrs growth 1852 students1421 students (77%)1609 students795 students

2450 students (8%)
1929 students (8%)
2003 students (8%)
2163 students (8%)

